## WEEKEND ROAD CLOSURE Mitchell Freeway & Burns Beach Road 7pm, Friday 19 August to 5am, Monday 22 August 2016

To upgrade the Mitchell Freeway/Burns Beach Road interchange, roads will be closed to all traffic from **7pm**, **Friday 19 August to 5am**, **Monday 22 August 2016:** 

- Mitchell Freeway northbound between Shenton Avenue and Burns Beach Road.
- Burns Beach Road eastbound between Connolly Drive and the Mitchell Freeway on southbound on-ramp.
- Burns Beach Road westbound between the Mitchell Freeway southbound on-ramp and Sunlander Drive.

If possible, plan your journey to avoid the Shenton Avenue freeway exit and allow extra time to reach your destination.

Attached detour maps show closures and suggested detour routes. Please note, local traffic access will be maintained to Sunlander Drive at all times.

Signage will be in place to guide road users through the detours.

For further road closure information, please call 1800 883 402 or email MFEenquiries@cpbcon.com.au.

**Public Transport (Train and Bus Services)** Train services to stations north of Joondalup Station will be affected from Friday 19 August to Monday 22 August.



**Australian Government** 

**BUILDING OUR FUTURE** 

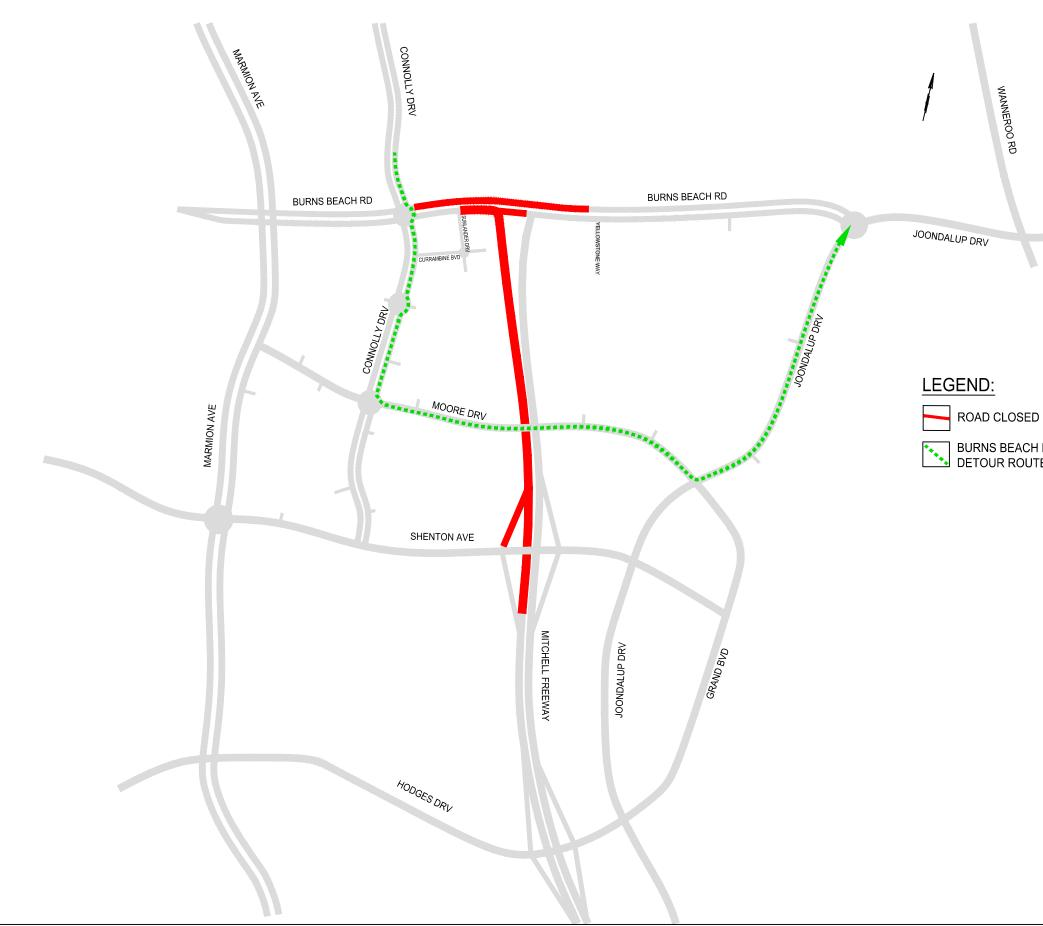




Bus routes will also be affected on Burns Beach Road between Connolly Drive and Yellowstone Way. For more information visit <u>www.transperth.wa.gov.au</u> or phone 13 62 13.

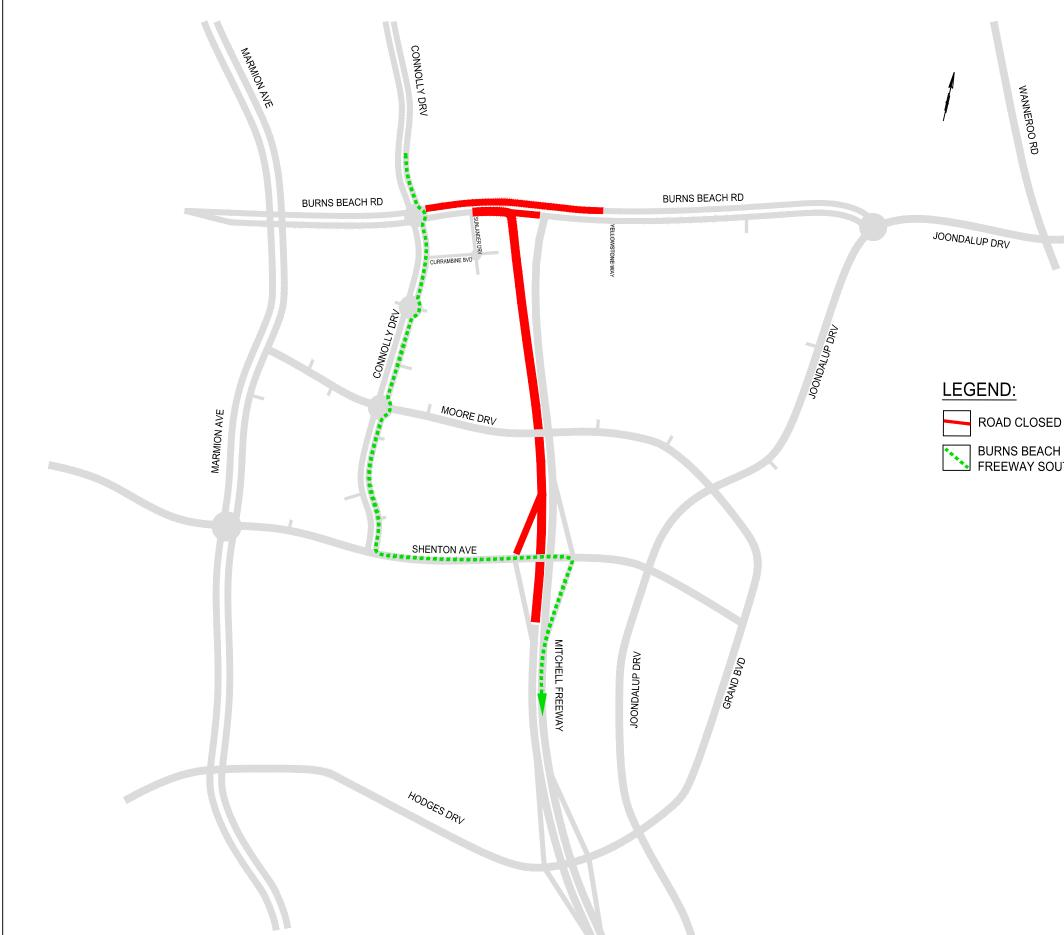


## BURNS BEACH ROAD & FREEWAY NORTH CLOSURE BURNS BEACH ROAD EASTBOUND DETOUR



BURNS BEACH ROAD EASTBOUND DETOUR ROUTE

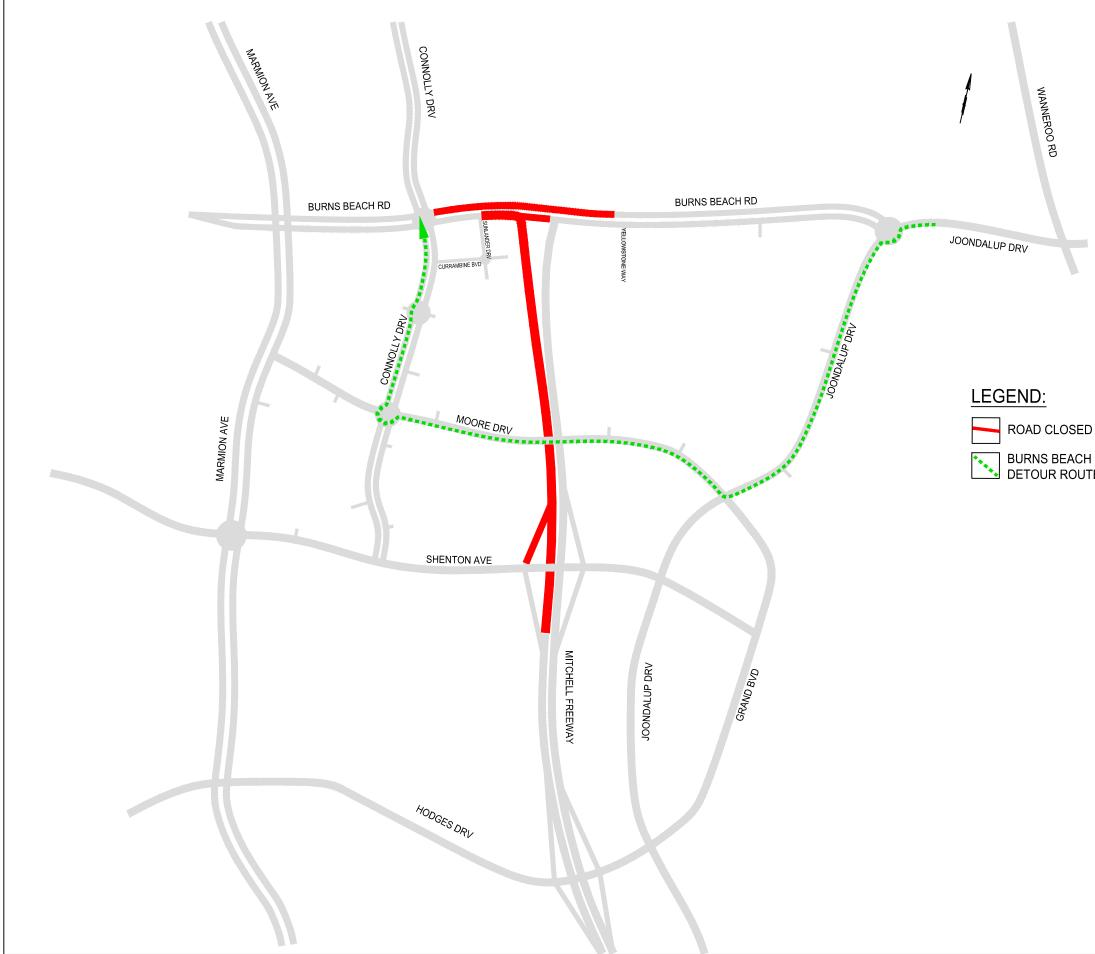
## **BURNS BEACH ROAD & FREEWAY NORTH CLOSURE** BURNS BEACH ROAD EASTBOUND TO FREEWAY SOUTH DETOUR





BURNS BEACH ROAD EASTBOUND TO FREEWAY SOUTH DETOUR ROUTE

## **BURNS BEACH ROAD & FREEWAY NORTH CLOSURE** BURNS BEACH ROAD WESTBOUND DETOUR



BURNS BEACH ROAD WESTBOUND DETOUR ROUTE